

TRANSITIONING FROM DISCOVERY TO MINING

ASX | BC8

Disclaimer and Disclosure



Disclaimer

This presentation includes forward-looking statements. When used in this document, the words such as "could", "plan", "estimate", "expect", "intend", "may", "potential", "should" and similar expressions are forward-looking statements. Although Black Cat Syndicate Limited. ("Black Cat") believes that the expectations reflected in these forward-looking statements are reasonable, such statements involve risks and uncertainties and no assurance can be given that actual results will be consistent with these forward-looking statements.

This presentation has been prepared by Black Cat for the purpose of providing an overview of its current prospects and development strategy to recipients. This presentation and its contents are provided to recipients in confidence on the basis that it may not be reproduced or disclosed in whole or in part to any other person, without the written consent of Black Cat.

This presentation is provided on the basis that neither Black Cat nor its respective officers, shareholders, related bodies corporate, partners, affiliates, employees, representatives and advisers, make any representation or warranty (express or implied) as to the accuracy, reliability, relevance or completeness of the material contained in this presentation and nothing contained in the presentation is, or may be relied upon, as a promise, representation or warranty, whether as to the past or the future. Black Cat hereby excludes all warranties that can be excluded by law.

All persons should consider seeking appropriate professional advice in reviewing the presentation and all other information with respect to Black Cat and evaluating the business, financial performance and operations of Black Cat. Neither the provision of the presentation nor any information contained in the presentation or subsequently communicated to any person in connection with the presentation is, or should be taken as, constituting the giving of investment advice to any person.

Competent Person's Statements

** Information on historical results outlined in this presentation together with JORC Table 1 information, is contained in the Independent Geologist's Report within Black Cat's Prospectus dated 27 November 2017, which was released in an announcement on 25 January 2018.

The information in this announcement that relates to geology and exploration results was compiled by Mr Edward Summerhayes, who is a Member of the AIG and an employee, shareholder and option holder of the Company. Mr Summerhayes has sufficient experience which is relevant to the style of mineralisation and type of deposit under consideration and to the activity being undertaken to qualify as a Competent Person as defined in the 2012 Edition of the 'Australasian Code for Reporting of Exploration Results, Mineral Resources and Ore Reserves'. Mr Summerhayes consents to the inclusion in the report of the matters based on the information in the form and context in which it appears.

Black Cat confirms that it is not aware of any new information or data that materially affects the information in the original reports (referencing historic and new company announcements), and that the form and context in which the Competent Person's findings are presented have not been materially modified from the original reports. Where the Company refers to the Mineral Resources in this report (referencing previous releases made to the ASX), it confirms that it is not aware of any new information or data that materially affects the information included in that announcement and all material assumptions and technical parameters underpinning the Mineral Resource estimate with that announcement continue to apply and have not materially changed. All amounts shown are in Australian dollars unless otherwise stated.

Gold Intercepts are based on 1 g/t cut-off with <1m of internal dilution.

Bulong Gold Project Transitioning from Discovery to Mining



- Consolidation of the Bulong Gold Field since listing January 2018
- Ideal project with low barriers to mining 25km east of Kalgoorlie
- Extremely active drilled +50,000m in 18 months
- Resource (September 2019) 2.6Mt @ 2.4 g/t Au for 206,000 oz
- Strong growth continuing only 25% of prospective corridors tested
- Feasibility study due June 2020 quarter
- Experienced team can transition from exploration to mining

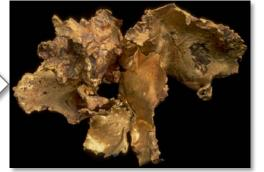
The Opportunity Simple Structure, Strong Support, Experienced Team




Corporate Information				
ASX Code	BC8			
Share Price (16 Oct 2019)	\$0.425			
Shares on Issue	84.0M			
Options @ ~\$0.23	17.3M			
Market Capitalisation	\$35.7M			
Cash (30 Sep 2019 + placement)	\$6.7M			
Enterprise Value	\$29.0M			
Escrowed Shares	13.8M			
Top 20 Holders	43%			
JMEI Allocation (2020)	\$1.5M			

Board of Directors and Key Management				
Paul Chapman	Non Executive Chairman			
Gareth Solly	Managing Director			
Les Davis	Non Executive Director			
Alex Hewlett	Non Executive Director			
Mark Pitts/Dan Travers	Joint Company Secretary			
Alistair Thornton	Feasibility Study Manager			
Damien Keys	Chief Geological Advisor			
Ned Summerhayes	Exploration Manager			

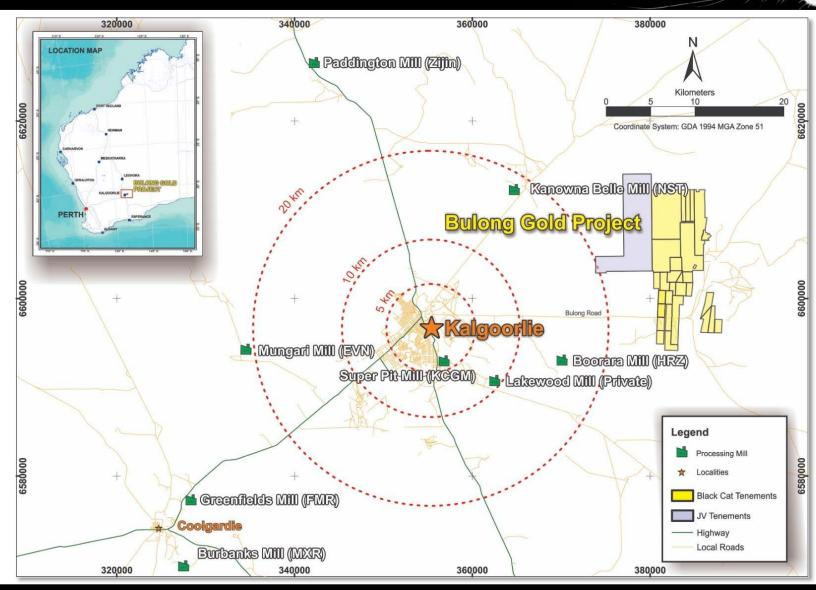
Underground gold specimens from Queen Margaret Mine on display at Kalgoorlie Museum





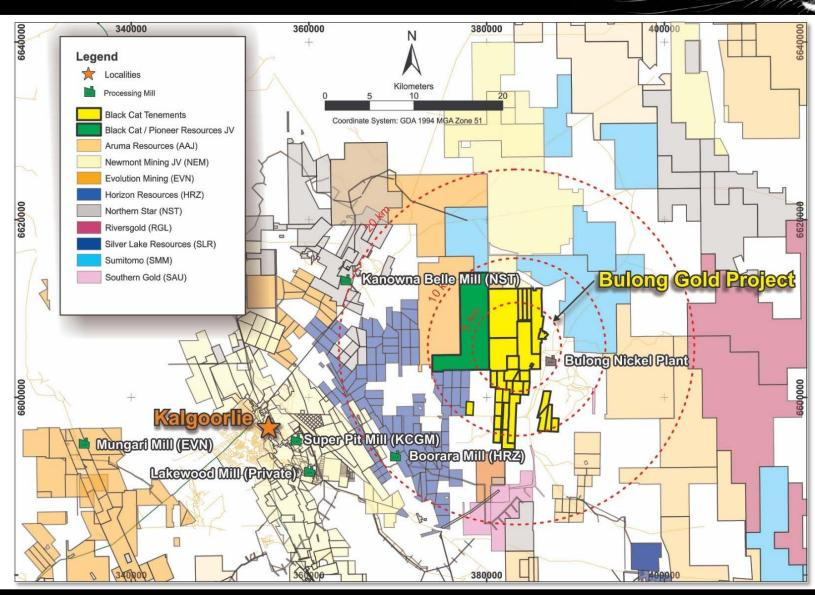
Bulong Gold Project Low Barriers to Mining

- Proven gold region
 - 25km from Kalgoorlie
- Pre-WW1 mining
 - ~152,000 oz @ >1oz/t
- Excellent infrastructure
 - sealed road
 - mains power
 - regional mills
 - workforce
- Resource on mining leases



Bulong Gold Project Good Hunting Ground

- Tightly held tenements
- Consolidated by Black Cat
 - enabling systematic exploration for the first time
 - growing through acquisition/JV
- Control of 128km²
 - including granted and pending
- Surrounded by major players



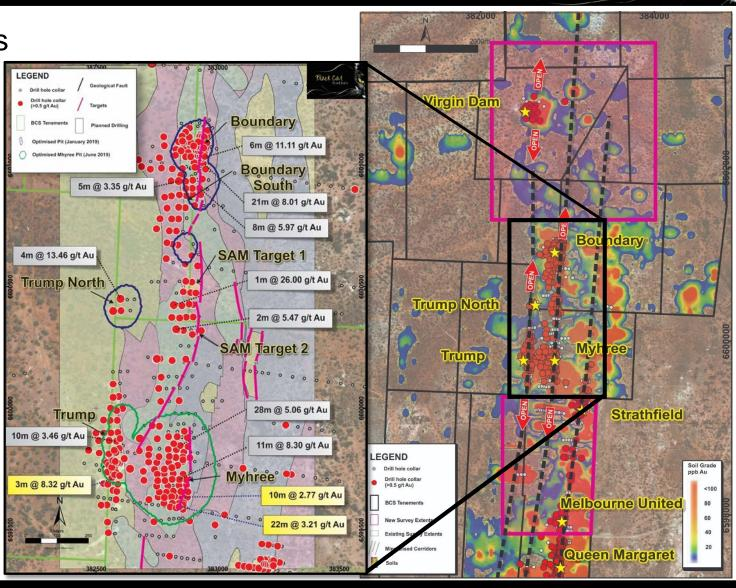
Bulong Rediscovered Strong News Flow - Delivering Results



• First effective exploration in 20 years

- reinterpretation and 3D models

- Active
 - +50,000m of drilling in 18 months
 - efficient <\$44 per drill metre (RC and DD)
- Systematic
 - delineation of prospective corridors
 - new geophysical data (SAM surveys)
- Successful
 - discovery of multiple new gold lodes
- Growing robust Resource base
 - zero to 206,000 oz Resource in 18 months
- Transition to mining underway
 - Feasibility Study due in June 2020 quarter



Robust Resource 2.6Mt @ 2.4 g/t Au for 206koz

- Resources remain open along strike and at depth
- 82% of Resource (168,000 oz)¹ potentially open pit minable
- Majority of Resources on granted Mining Leases
- Discovery cost of A\$21/oz; Acquisition cost of A\$5.20/oz
- Explored only 25% of the three southern corridors
- Next Resource update during March 2020 quarter

Bulong Gold Project	Tonnes	Grade	Contained Oz
	'000	g/t Au	'000
Boundary (September 2019)	625	2.1	41
Myhree (June 2019)	1,388	2.7	119
Queen Margaret (December 2018)	358	2.3	27
Trump (September 2019)	256	2.3	19
TOTAL	2,627	2.4	206

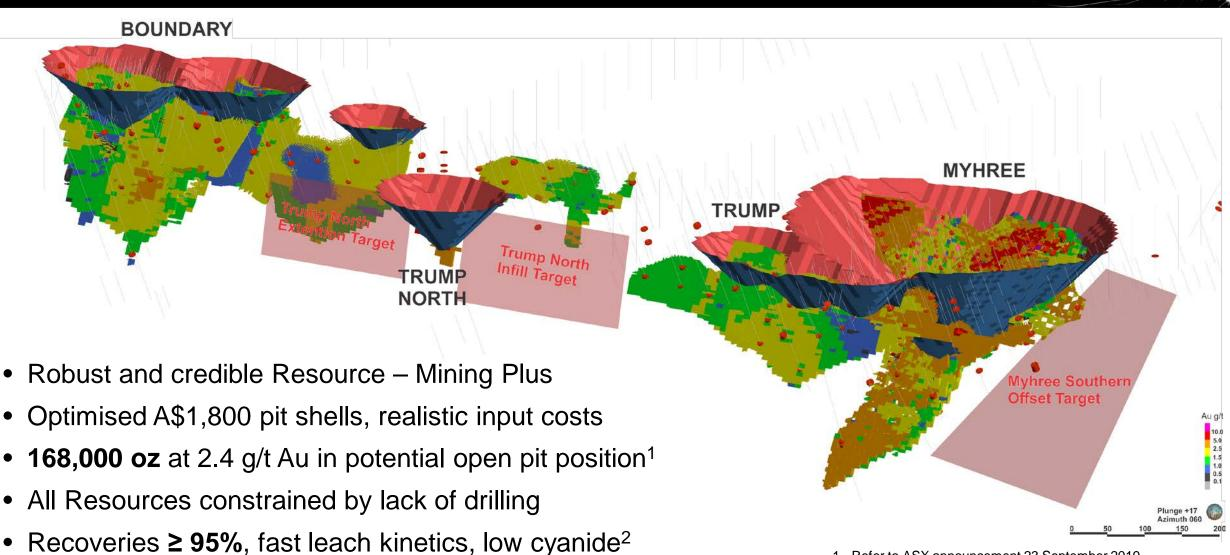
Trump North Strathfield LEGEND

^{1.} Refer to ASX announcements 18 February 2019, 16 July 2019 and 23 September 2019

Building Mine-Ready Resources 168,000 oz in Open Pit Resource



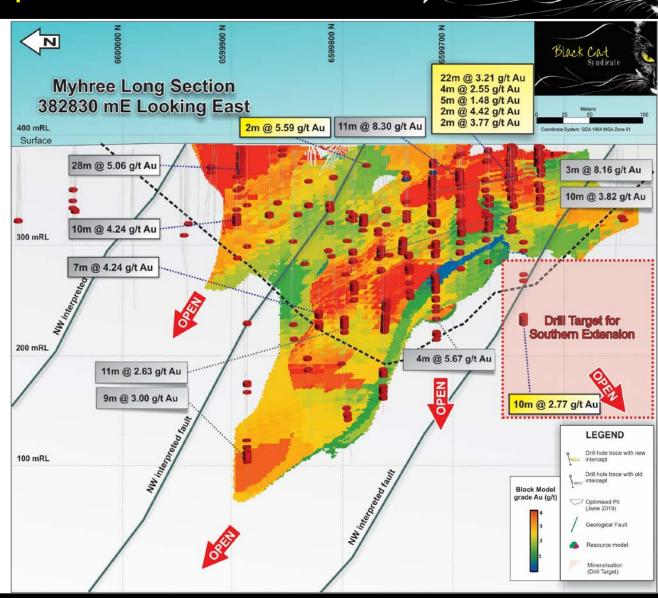
Refer to ASX announcement 23 September 2019
 Refer to ASX announcement 10 October 2019



Myhree

From Discovery to Potential Development

- Discovery June 2018
- Upgraded Resource June 2019
 - 1.4Mt @ 2.7 g/t for 119,000 oz
 - open at depth
- Thick high grade open pit mineralisation
 - 0.98Mt @ 3.0 g/t for 93,500 oz (main lodes)
 - 0.25Mt @ 1.3 g/t for 10,500 oz (FW lodes)
- Infill drilling for Resource confidence including first diamond holes:
 - 1.7m @ 335.96 g/t Au from 52.2m (19MYDD003)¹
 ➤ Including 0.5m @ 1130 g/t Au
 - **7.0m @ 9.84 g/t Au from 59.5m** (19MYDD003)
 - **4.74m @ 5.99 g/t Au from 166.26m** (19MYDD001)
- Extensional drilling for growth
 - possible fault offset position identified to the south²
 - 1. Refer to ASX announcement 16 October 2019
 - 2. Refer to ASX announcement 19 September 2019



Feasibility Study Advancing on Schedule

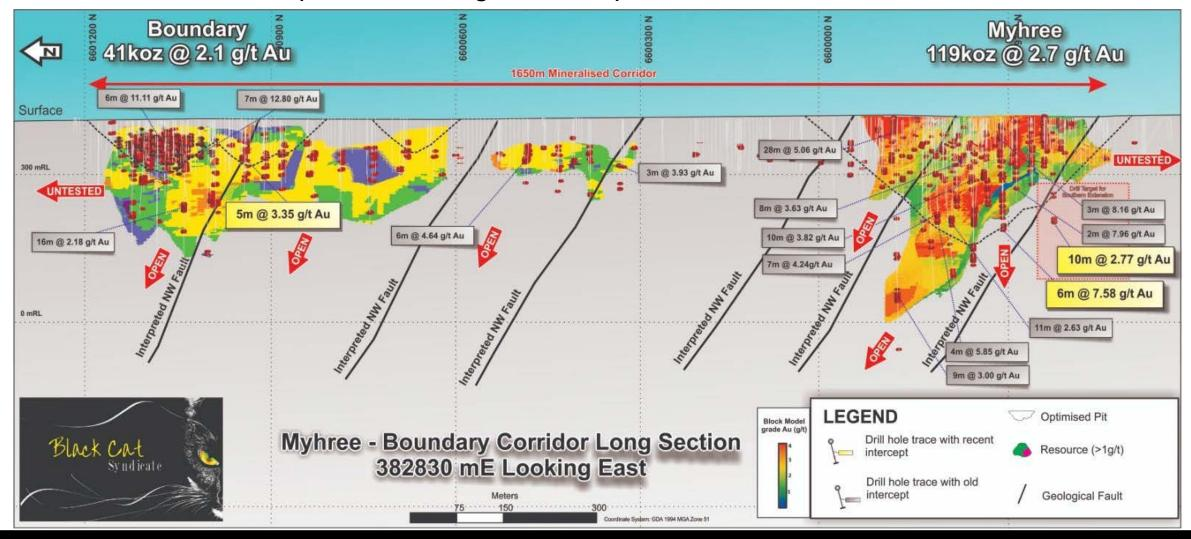
- Feasibility Study assessing Myhree as <u>baseload producer</u>
- Potential satellite mines (<2km from Myhree):
 - Queen Margaret
 - Melbourne United
 - Strathfield
 - Trump and Trump North
 - Boundary
- Experienced Study Manager appointed
- Baseline environmental studies complete with no issues
- Recoveries ≥ 95%, fast leach kinetics, low cyanide¹
- Other study areas are well advanced
- Study and Permitting to be completed in June 2020 quarter



Myhree to Boundary Corridor Building a Larger Mining Scenario



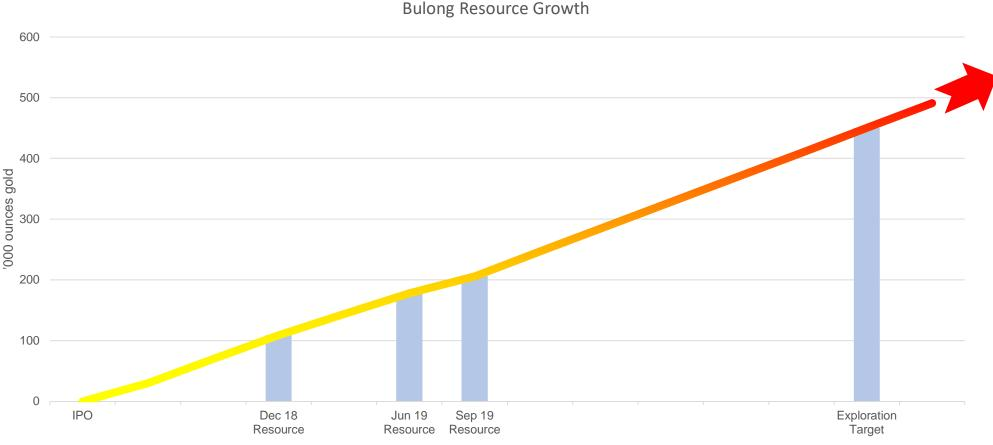
Additional Resource potential along under-explored corridor



Interim Resources..... Building Scale and Momentum



- Rapid discovery and conversion of Exploration Targets
- Resource updates scheduled for March and September 2020 quarters

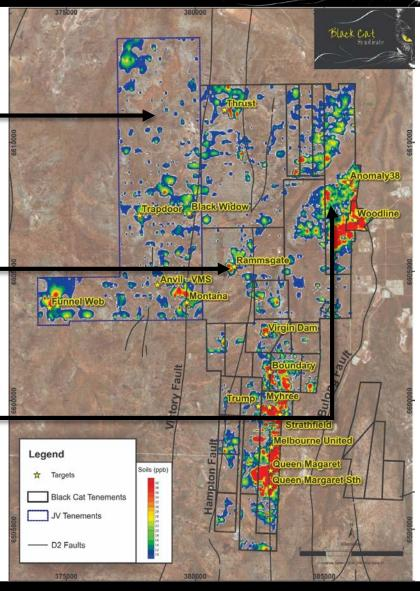


As outlined in the Company's IPO Prospectus (refer ASX announcement 25 January 2018) the Independent Expert outlined an Exploration Target of 4,550,000 to 7,000,000 tonnes at 1.5 to 2.0 g/t Au**. See Appendix for supporting information. The potential quantity and grade is conceptual in nature, there has been insufficient exploration to estimate a Mineral Resource and, it is uncertain if further exploration will result in the estimation of a Mineral Resource.

Potential to the North Good Plumbing and Under Explored

Black Cat Syndicate

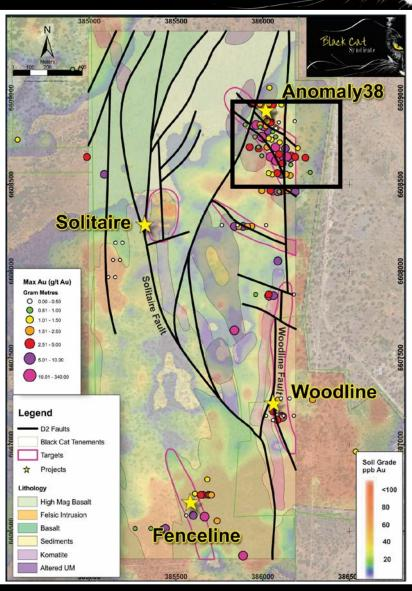
- D2 Faults act as excellent conduits for gold mineralisation
- Balagundi (BC8 earning 75%, 25% PIO)¹
 - adjacent to Victory Fault (D2)
 - significant gold and base metal anomalies
 - hosted by mafic volcanics and volcaniclastic sediment
 - underexplored sparse early stage drilling
- Kanowna Style Package
 - adjacent to Hampton Fault (D2)
 - continuation of Myhree-Boundary, Trump and Queen Margaret Corridors
 - hosted by polymictic sediment, intrusive and ultramafic
 - grossly underexplored only broad spaced shallow drilling
- Greater Woodline
 - adjacent to Bulong Fault (D2)
 - one of the largest alluvial goldfields in WA (source of 100oz nuggets)
 - hosted by basaltic and ultramafic rock
 - underexplored and ready to drill



1. Refer to ASX announcement 25 July 2019

Greater Woodline Area Future Resource Potential

- Extensive soil anomalism
- Numerous high grade historic intercepts
- New SAM survey reveals numerous targets
- Drilling to commence at priority targets:
 - Anomaly 38
 - o 2m @ 47.60 g/t Au from 116m**
 - Woodline
 - o 12m @ 8.86 g/t Au from 66m**
 - Fenceline
 - o 2m @ 7.96 g/t Au from 126m**
 - Solitaire
 - o no drilling
 - Known Nickel mineralisation at Woodline
 - Remains a secondary target
 - o 14m @ 1.67% Ni from 70m**
 - o 4m @ 1.57% Ni from 84m**



^{**} Refer to Prospectus

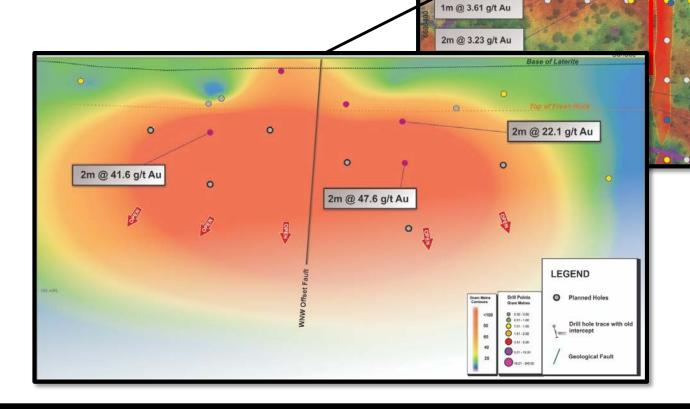
Anomaly 38 High Grade and High Potential

Black Cat Syndicate

2m @ 2.42 g/t Au

Anomaly 38

- Last drilled in 2001 by Anglo Gold
 - exploring for multi-million ounce open pit
- SAM survey has modelled potential high grade structures
- Previous drilling includes:
 - 2m @ 47.60 g/t Au from 116m**
 - 2m @ 41.66 g/t Au from 82m**
 - 7m @ 9.40 g/t Au from 31m**
 - 2m @ 22.10 g/t Au from 73m¹
 - 2m @ 13.65 g/t Au from 14m**
 - 1m @ 23.80 g/t Au from 52m**
- Follow up drilling to commence in October
 - ** Refer to Prospectus
 - 1 Refer to ASX announcement 6 November 2018



Black Cat Syndicate (BC8) Transitioning from Discovery to Mining



- Consolidation of the Bulong Gold Field since listing January 2018
- Ideal project with low barriers to mining 25km east of Kalgoorlie
- Extremely active drilled +50,000m in 18 months
- Resource (September 2019) 2.6Mt @ 2.4 g/t Au for 206,000 oz
- Strong growth continuing only 25% of prospective corridors tested
- Feasibility study due June 2020 quarter
- Experienced team can transition from exploration to mining

Connect With Us



6 / 16 Nicholson Road, Subiaco WA 6008

PO Box 572, Floreat WA 6014

P | +61 (0) 458 007 713

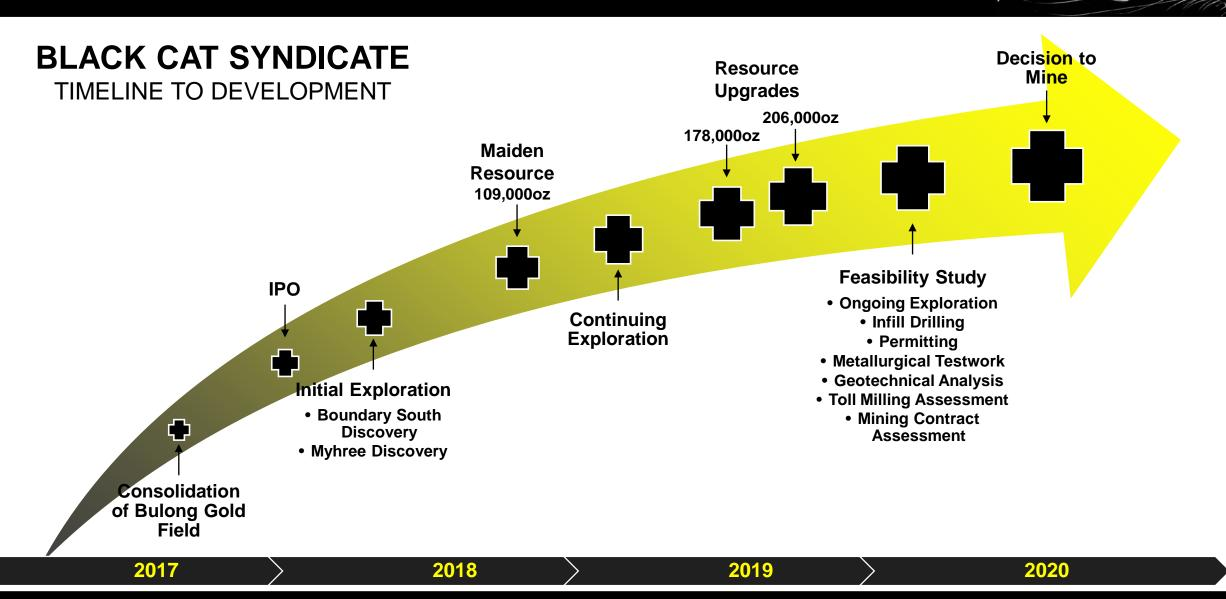
E | admin@blackcatsyndicate.com.au

Twitter / Facebook | @blackcatsyn8

ABN | 63 620 896 282

www.blackcatsyndicate.com.au







- Robust Mineral Resource:
 - 2.6Mt @ 2.4 g/t Au for 206,000 oz¹
- All resources remain open along strike and at depth

Bulong Gold Project	Cut-Off	Category	Tonnes	Grade	Contained Oz
Bulling Gold Project	g/t Au	Category	6000	g/t Au	'000
BOUNDARY (September 2019)	g/t Au		000	g/t Au	000
Open Pit (<90m below surface)	1.0	Indicated Inferred	124 351	2.2 1.9	9 21
Underground (>90m below surface)	2.0	Indicated Inferred	- 150	2.3	- 11
SUB TOTAL			625	2.1	41
MYHREE (June 2019)					
Open Pit (<210m below surface)	1.0	Indicated Inferred	377 851	2.7 2.6	33 71
Underground (>210m below surface)	2.0	Indicated Inferred	- 160	2.9	- 15
SUB TOTAL			1,388	2.7	119
QUEEN MARGARET (December 2018)					
Open Pit (<65m below surface)	1.0	Indicated Inferred	36 221	2.2 2.1	3 15
Underground (>65m below surface)	2.0	Indicated Inferred	- 101	2.8	- 9
SUB TOTAL			358	2.3	27
TRUMP (September 2019)					
Open Pit (<75m below surface)	1.0	Indicated Inferred	25 202	3.0 2.1	2 14
Underground (>75m below surface)	2.0	Indicated Inferred	- 29	- 3.1	3
SUB TOTAL			256	2.3	19
TOTAL AMOUNT			2,627	2.4	206



Myhree Metallurgical Testwork

Grind Optimisation and Recovery results¹

Oxide Composite (2.60 g/t Au)					
	212µm	150µm	106µm	75μm	
Gravity Recovery (%)	35.42	34.70	34.79	34.89	
Total Recovery (%)	92.85	95.33	96.29	97.26	
Leach Residue (g/t)	0.18	0.12	0.10	0.07	

Transitional Composites (2.24 g/t Au)				
	212µm	150µm	106µm	75μm
Gravity Recovery (%)	20.82	21.15	21.49	21.19
Total Recovery (%)	96.20	96.54	97.47	97.69
Leach Residue (g/t)	0.07	0.07	0.05	0.05

Fresh Composites (4.12 g/t Au)				
	212µm	150µm	106µm	75µm
Gravity Recovery (%)	51.81	51.35	51.94	51.22
Total Recovery (%)	93.67	95.02	96.71	97.61
Leach Residue (g/t)	0.15	0.12	0.08	0.06

Metallurgical recovery data from Myhree RC composite samples

1. Refer to ASX announcement 10 October 2019



Exploration Target - Supporting Information

CSA Global developed an Exploration Target for the Bulong Gold Project in November 2017. The potential quantity and grade of the Exploration Target was conceptual in nature, as there had been insufficient exploration to estimate a Mineral Resource and, it was uncertain whether further exploration would result in the estimation of a Mineral Resource. CSA Global made the following comments in relation to the Exploration Target:

"Included within the Queen Margaret Exploration Target is a higher-grade subset of 300,000–400,000 tonnes grading 2.5–3.5 g/t Au, based on a narrow vein scenario. Within the Queen Margaret Exploration Target, production from historical underground workings was 100,209 tonnes grading 34.2 g/t Au for 110,217oz. It is not unreasonable to expect similar high-grade material to exist within the Queen Margaret Exploration Target area, evidenced by grades within historical drilling. Due to the nature of these high-grade lodes and, how the Exploration Target was developed, it is difficult to reflect these high-grade lodes effectively within the Exploration Target.

The Exploration Target is based on historical drilling (RAB, AC, RC and diamond) at the Queen Margaret and other exploration prospects (Boundary, Strathfield, Trump, Virgin Dam, Anomaly 38 and Woodline). At Queen Margaret and Virgin Dam, both narrow vein and bulk mining scenarios were investigated. At the other prospects, only a bulk mining scenario was applied. Historical underground workings were used as a guide for determining the geometry of the mineralisation, as was historical lithological logging.

For the narrow vein scenarios, the orientation was primarily based on interpreted mineralised structures. Grade specific isosurfaces based on these structures were developed in Leapfrog software, to determine a volume. A lower 1.00 g/t cut-off and no top cut were applied. A uniform bulk density of 2.7 t/m³ was applied, based on the interpreted bulk density range, being 1.9 t/m³ to 3.2 t/m³ of the lithologies present, and the depth of weathering. A simple block model was used to estimate the potential range of the gold grades within the narrow vein volumes.

For the bulk mining scenarios, grade specific isosurfaces were developed in Leapfrog software to determine a volume using a lower 1.00 g/t cut-off. A top cut of 20 g/t Au was applied to limit the effects of isolated high-grade values on the potential grade ranges. As with the narrow vein scenario, a uniform bulk density of 2.7 t/m³ was applied. A simple block model was used to estimate grade ranges within the grade shells."

Competent Person's Statement

The information in this release that relates to the Exploration Target has been compiled by Ms Leah Moore. Ms Moore is a full-time employee of CSA Global Pty Ltd and has acted as an independent consultant on the Bulong Gold Project Exploration Target estimation. Ms Moore is a Member of the Australian Institute of Geologists and has sufficient experience with the style of mineralisation, deposit type under consideration and to the activities undertaken to qualify as a Competent Person as defined in the 2012 Edition of the 'Australasian Code for Reporting of Exploration Results, Mineral Resources and Ore Reserves (The JORC Code)'. Ms Moore consents to the inclusion in this report of the information relating the Exploration Target in the form and context in which it appears.